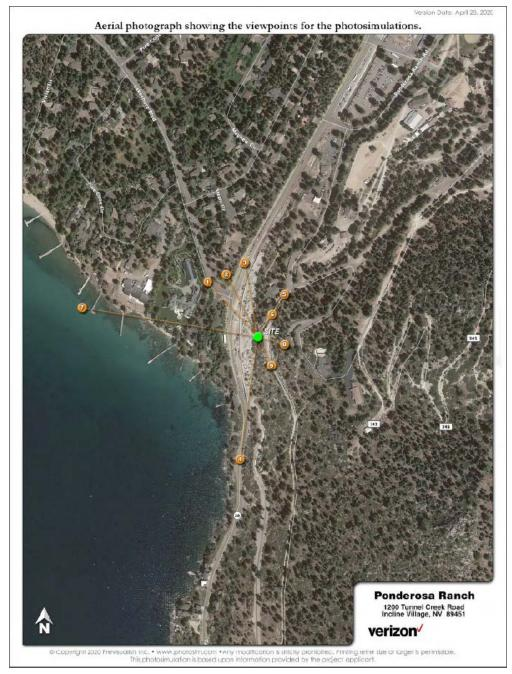
Ponderosa Ranch

Photosimulations


1200 Tunnel Creek Road

Incline Village, NV 89451

























This photosimulation is based upon information provided by the ordest applicant.

Confidential and proprietary materials for authorized Verizon personnel and outside agencies only. Use, disclosure or distribution of this material is not permitted to any unauthorized persons or third parties except by written agreement.




right 2020 Previsualists Inc. • www.photosim.com •Any modification is sticitly provibiled. Printing letter size or larger is permissible. This photosimulation is based upon information provided by the project applicant. Confidential and proprietary materials for authorized Verizon personnel and outside agencies only. Use, disclosure or distribution of this material is not permitted to any unauthorized persons or third parties except by written agreement.





Confidential and proprietary materials for authorized Verizon personnel and outside agencies only. Use, disclosure or distribution of this material is not permitted to any unauthorized persons or third parties except by written agreement.





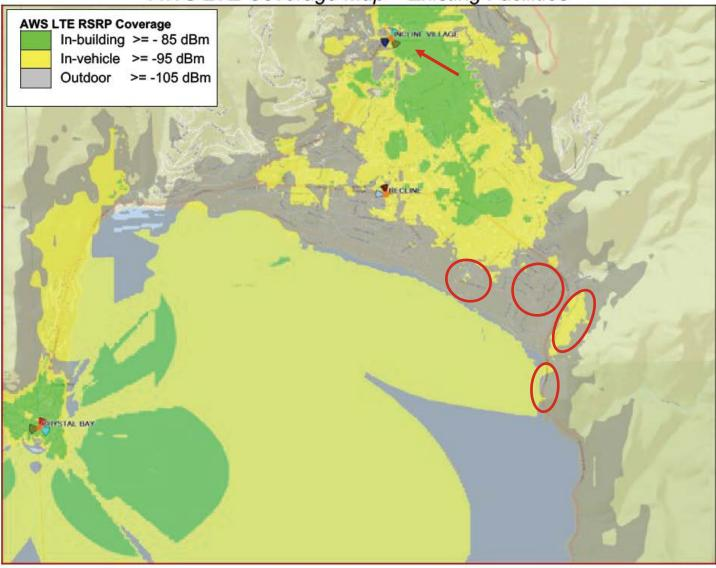




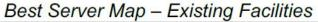
Up Next Jennifer Valencia

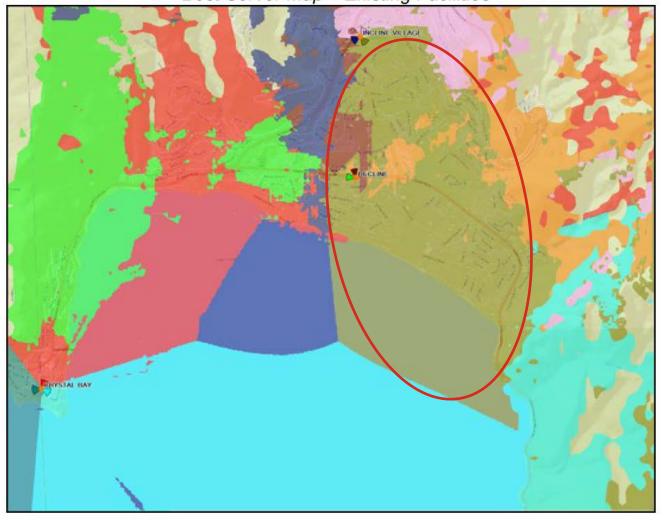


AWS LTE Coverage Map – Existing Facilities





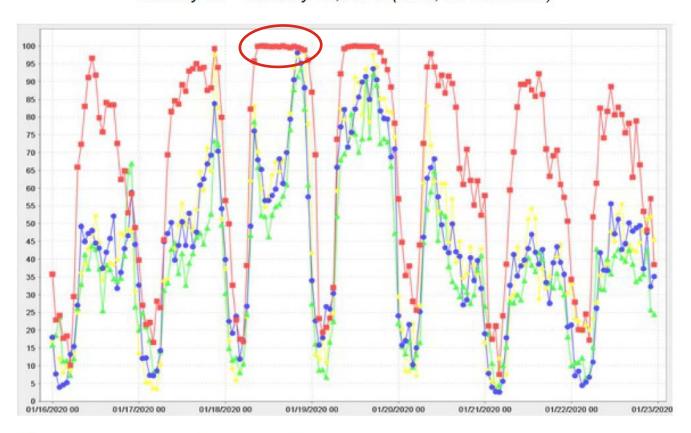








Downlink Channel TTI Occupancy Incline Village Facility January 16 – January 23, 2020 (MLK, Jr. Weekend)



- 700 MHz DL TTI Occupancy %
- AWS DL TTI Occupancy %
- PCS DL TTI Occupancy %
- 850 MHz DL TTI Occupancy %



AWS LTE Coverage Map – Including Proposed Facility **AWS LTE RSRP Coverage** INCLINE VILLAGE In-building >= - 85 dBm In-vehicle >= -95 dBm Outdoor >= -105 dBm DESCINE



Up Next Paul Albritton

