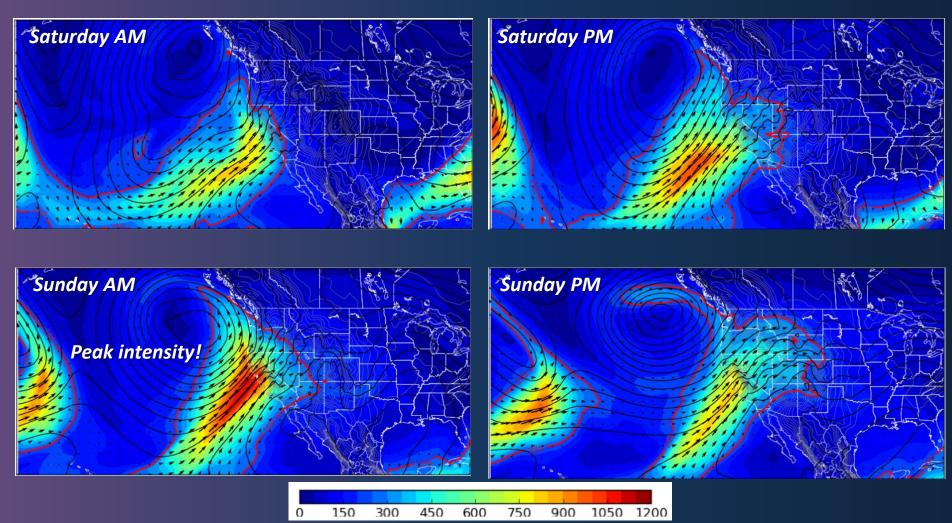
# **Atmospheric River Simulation**

One of the most impressive AR setups forecasters have seen in years



Integrated Vapor Transport (wind energy + moisture) from GEFS. 750+ is strong AR.

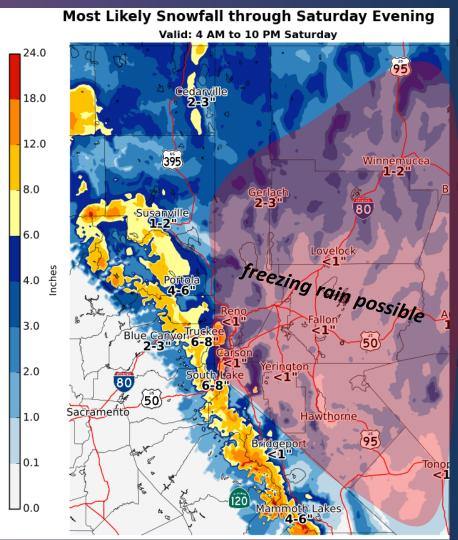








## **Initial Hit of Snow, Freezing Rain Saturday**



- Timing Onset between 4-10 AM Saturday. On/off mix of snow, freezing rain, rain Sat into Sat eve. Transition to all rain by daybreak Sun.
- Impacts Travel disruptions likely Sat through the day around Reno, Washoe Co. Will impact flood prep efforts. Local power interruptions.

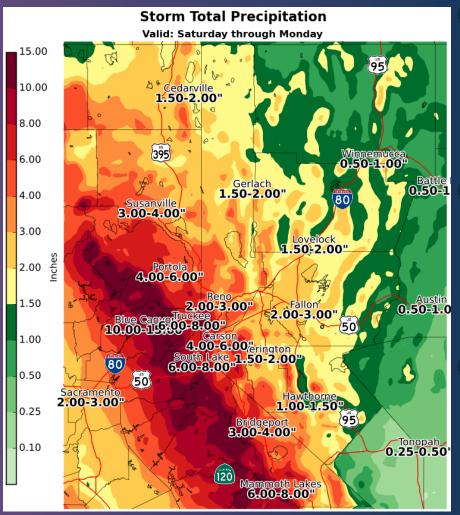
A little ice is not nice.

**Confidence – High** in seeing a wintry mix but **uncertain** in the ratio of snow vs freezing rain for valleys around Reno/Sparks.





## Prolonged, Strong Atmospheric River Sat-Mon



- Timing Torrential rain starting Sat night mountains, Sun daybreak W Nev. Lasting through Sun Eve. Highest flooding risks Sunday-Monday. Turn back to snow or rain Monday – including Reno
- Impacts High risk of flooding on creeks, burn areas, urban poor drainage, construction areas, and rivers. Rock slides in steep terrain. Ingredients are lining up for significant flooding think 2005.
- Confidence High in seeing a series of strong, wet storms next weekend with flooding. High confidence in seeing significant regional flooding but Medium on the severity of flooding room for fluctuations still.





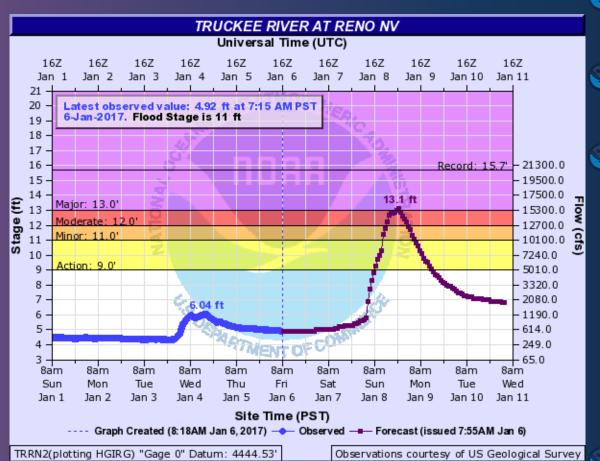






### Truckee River @ Reno

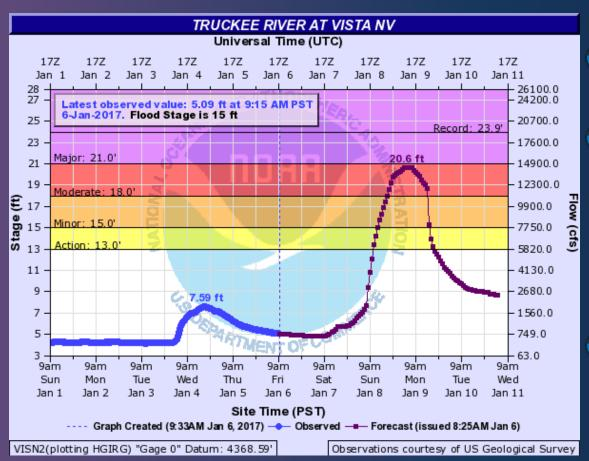




- Very rapid rise Sunday
- Above flood 1 PM Sun to
  5 AM Mon. Peak 9 PM Sun.
- If river forecast errs could go higher.
  - Major flooding with serious damage from Mogul to Highway 395. Trailer parks along river serious impacts. Downtown Reno begin to have flooding...1 to 2 feet. Idlewild and Wingfield Parks flooded about 6 feet deep.
- Compare Dec 31 2005 hit13.5 ft



### Truckee River @ Vista



- Very rapid rise Sunday
- Above flood 1 PM Sun to 4 PM Mon. Peak 3-6 AM Mon.
- If river forecast errs could go higher.
- Moderate to major flooding from Highway 395 to Nixon including Sparks, Lockwood, Tracy and Wadsworth. Sparks industrial area flooded up to 6 feet. Watch airport closely!
- Steamboat Creek will see significant flooding. Hidden Valley...by Rosewood Lakes Golf Course...begins to flood.
- Compare Dec 31 2005 hit20.4 ft

## Messaging

# High Confidence in Widespread Flooding this Weekend

This is a once a decade event Flooding may be similar to 2005

This is not a "I'll believe it when I see it" forecast The time to prepare is now!



# What Can You Do? Flood Preparation

#### **Prepare NOW!**

- ✓ Clear drains and gutters of debris and snow.
- ✓ Have an emergency kit.
- ✓ Be aware of stream, drainage channels, canyons, and other areas known to FLOOD suddenly.
- ✓ Check www.nevadafloods.org for more information.
- ✓ Follow the instructions of local law enforcement and emergency personnel.
- ✓ Follow #NVFlood17 and #RenoFlood



Reno National Weather Service

Forecasting for the Sierra and western Nevada since 1905



## Words of Advice

- Now is the time to be working on preparations for flooding along rivers and near flood prone areas in the Sierra and W Nevada. Construction areas can have enhanced risk of flooding problems.
- Use 2005 flood for planning a "close enough" planning comparison tool. Some sites may exceed 2005 levels but uncertain by how much.
- Make good use of the today's break! Saturday weather will not be as favorable for flood preparations! Clear that snow away from drains, creeks. Clean gutters. Plan weekend staffing. Do your supply runs. Notify homeless and others without communications about flood.
- Keep flood response measures in place due to potential for 1-2 more atmospheric river storms next week. Not a guarantee of renewed flooding but there's a chance. Keep a close eye on the forecast!









weather.gov/reno



Fri

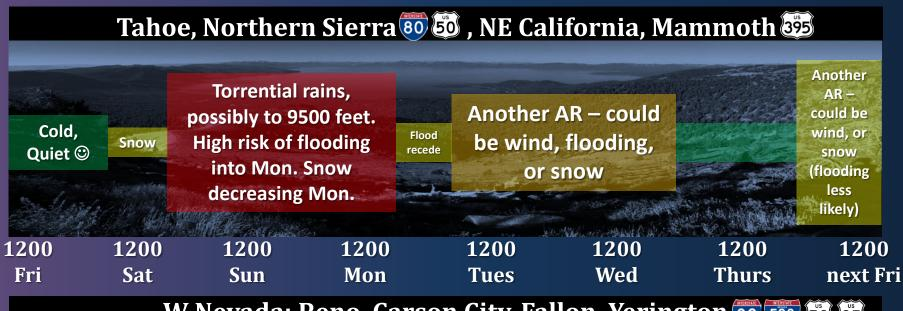
Sat

Sun

#### Hazards Timeline

For your situational awareness





#### W Nevada: Reno, Carson City, Fallon, Yerington 80 580 580 580



Tues

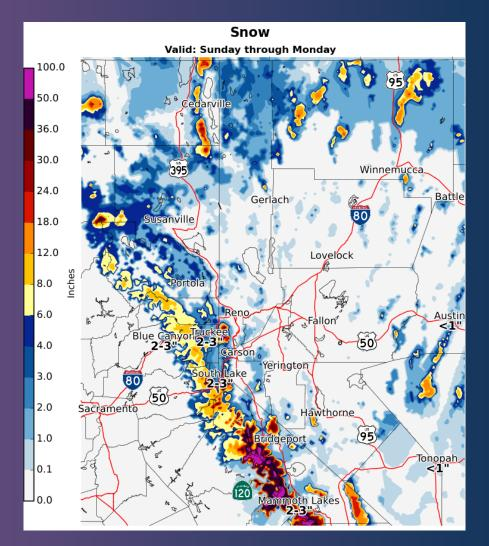
Wed

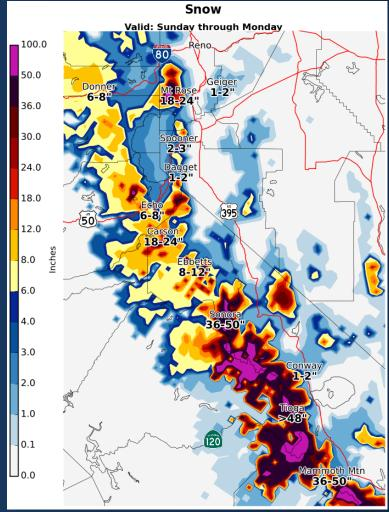
**Thurs** 

next Fri

Mon

# Sun-Mon Snowfall Projections









# Top Messages

January 6, 2017

- Changes Since Yesterday Confidence in significant regional flood continues to increase. Forecast peaks trending higher, longer duration later into Mon.
- **Break Today** Use it wisely for snow cleanup, preparations for weekend flooding. Conditions Saturday will deteriorate with snow, freezing rain hindering prep work.
- High Risk of Flooding Sun-Mon Major atmospheric river impact Sat-Mon. Initial wintry mix Saturday with snow, rain, or freezing rain in Sierra and W Nevada. May linger into Sat eve. Warming rapidly with torrential rains Sat night into Sunday and early Mon. Widespread flooding including rivers certain. One of the most favorable flood scenarios we've seen in years. Think 2005 for planning. Monday turn back to mountain snow, valley rain or snow showers then diminishing.
- **Another AR Tues/Wed, Maybe Fri**—Simulations favoring another AR **Tues-Wed**. Traditional winter storm, with mountain snow, valley rain or snow, and lots of wind. But within margin of forecast error we could see a warmer storm with flood risk.





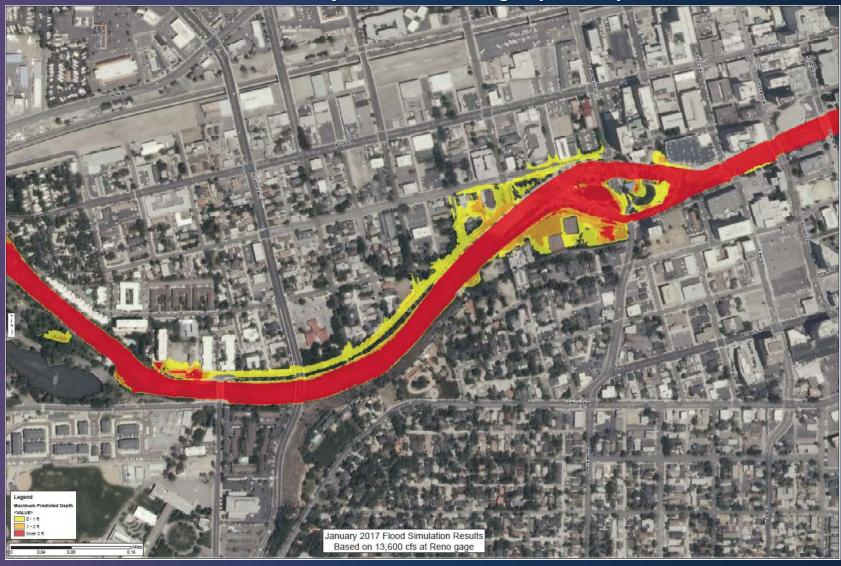




## Truckee River @ Reno



Source: Truckee River Flood Project. Based on slightly lower peak river levels.





## Truckee River @ Reno



Source: Truckee River Flood Project. Based on slightly lower peak river levels.

